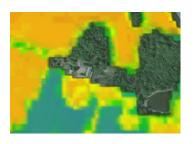
Sky View of Ragnabo Farm

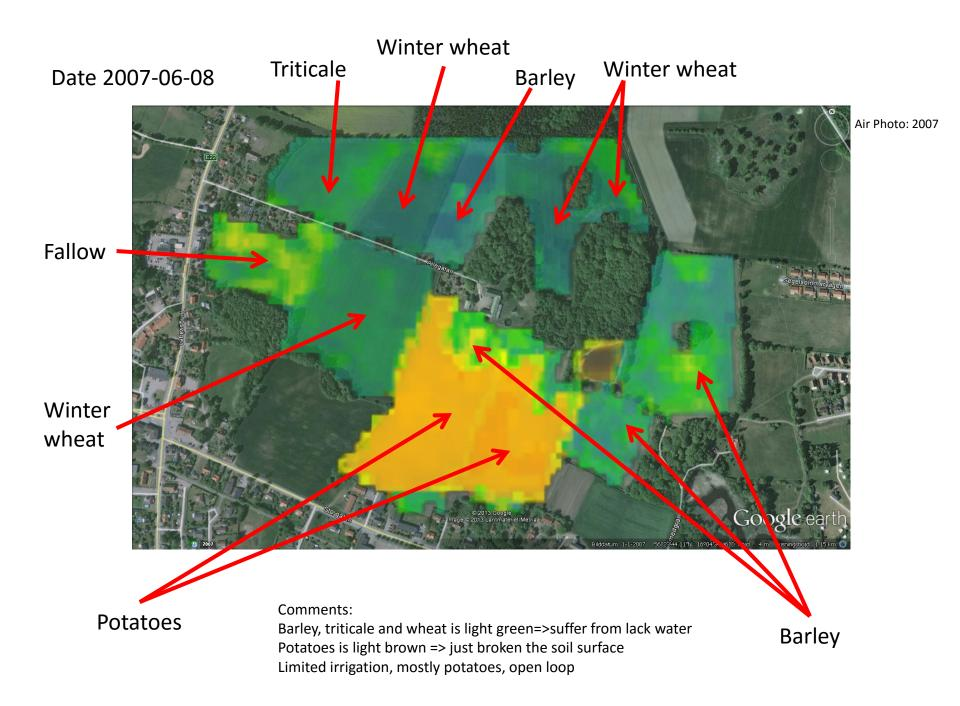
- Slides show yearly sky views seen from SPOT satellites from 2007-2015
- Vegetation index colored from red (desert) to blue (rich vegetation) shows relative 'growth condition'
- One slide per year, mostly in early June, some in late august with farmers comments on spec. things
- During the above years parts of the CDI* system was built in parallel.
- CDI is fully operational from 2014
- Note that vegetation index (growth condition) is dependent on fertilizer, irrigation, sunlight, temperature, soil structure, farmer skill etc. etc.

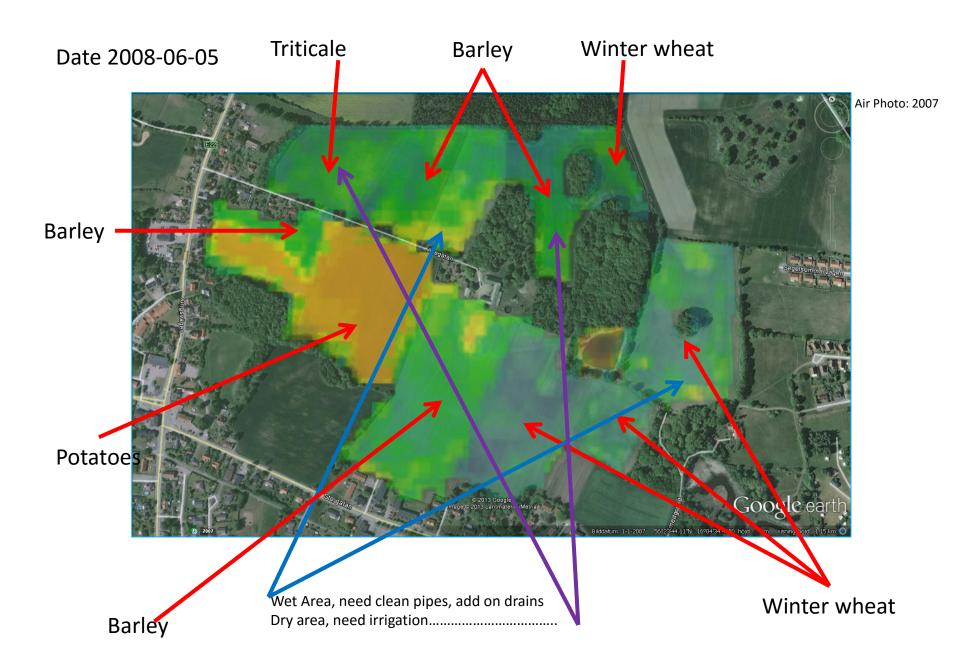


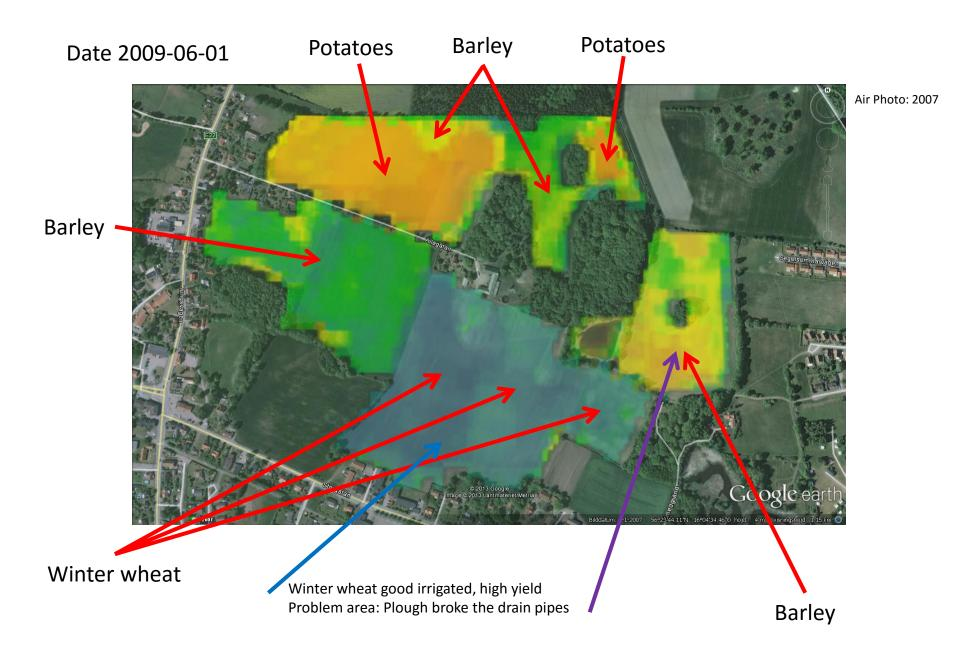


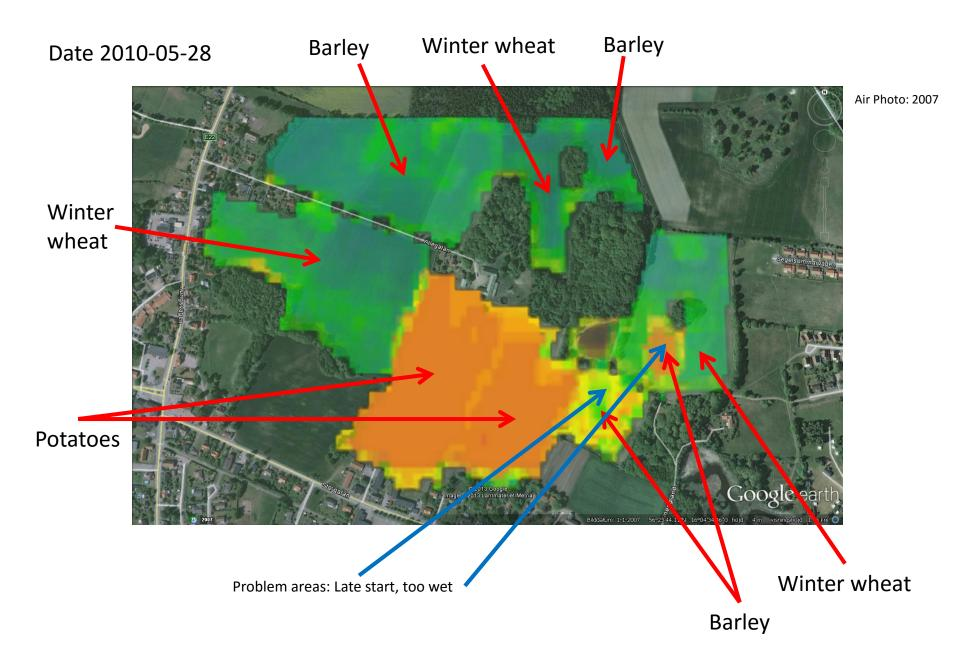


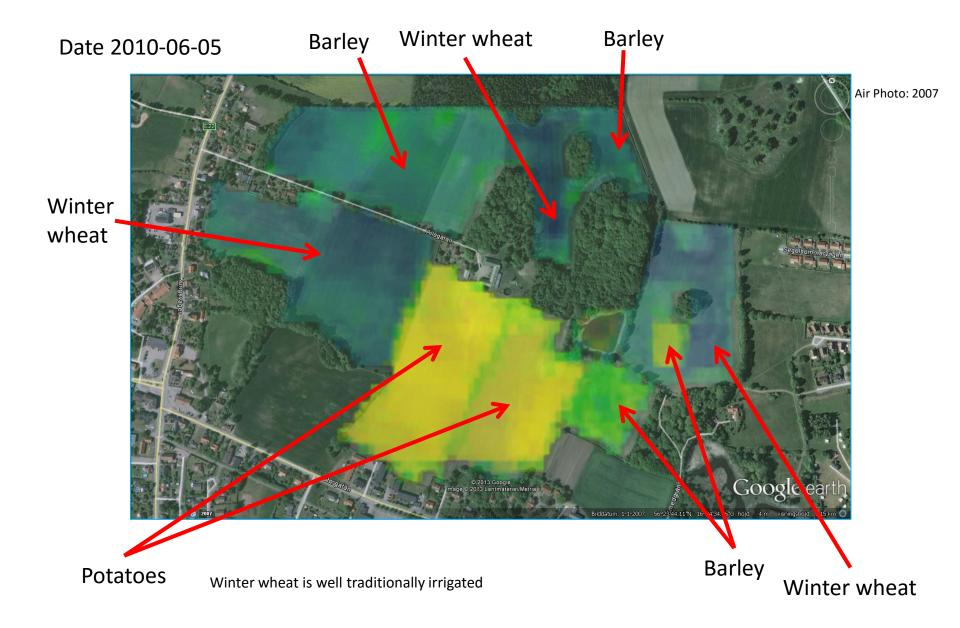
^{*}CDI = Control Drainage and Irrigation

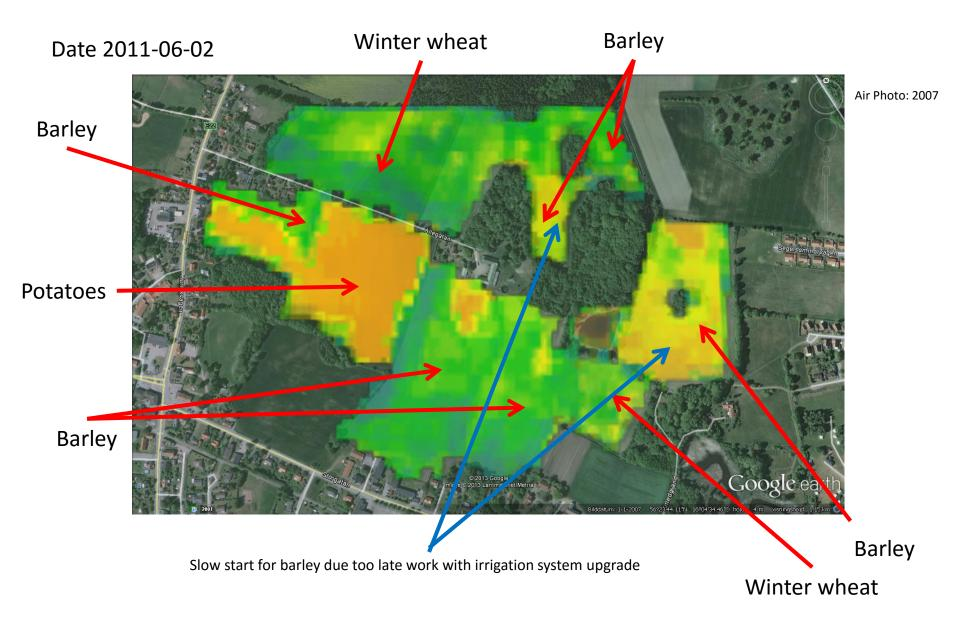


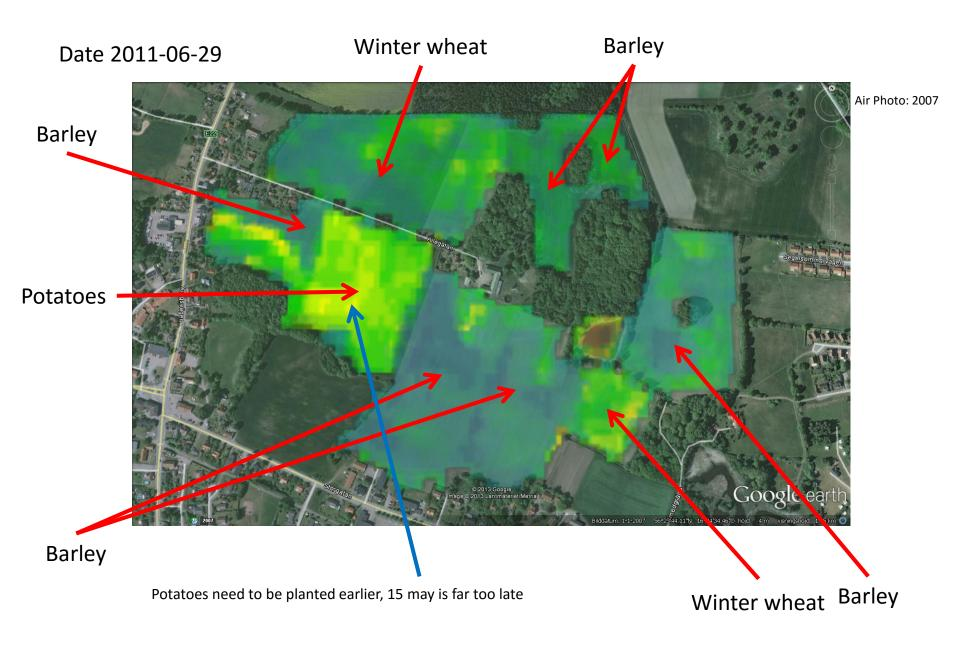


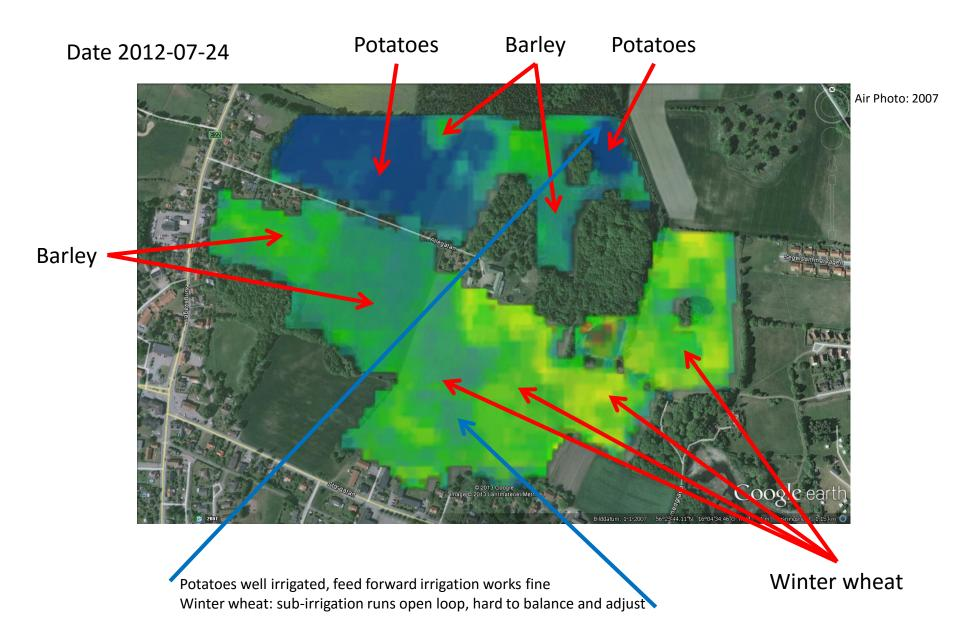


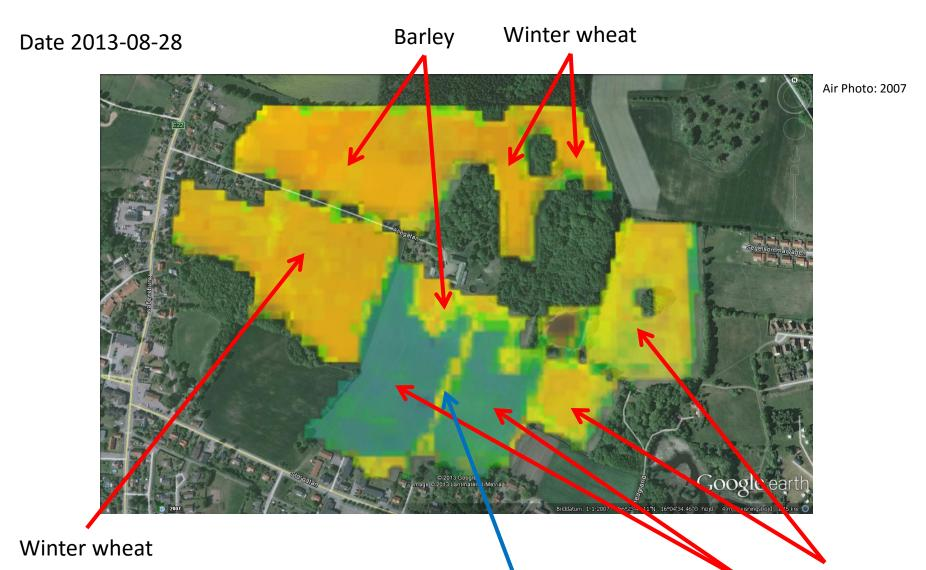












CDI system mostly finished. Controllers are well operating and balancing the system.

Picture is taken just after harvesting the winter wheat.

Strip of potatoes seed production, plants are cut off.......

Unfortenately no earliar satellite picture available this year.

Barley

Winter wheat Date 2014-04-26 Air Photo: 2007 Potatoes

Winter wheat

